Appendix B Environmental Protection (Darling Range Bauxite Mining Proposals) Exemption Order 2023

Alcoa Monthly Report
Clause 10





Monthly Reporting Dashboard – Page 1

Section 10 **Monitoring Potential Drainage Incidents Drainage Incidents Turbidity Data** Site Site 0 Huntly Huntly 41 Willowdale 0 Willowdale Total 0 Total 45

² Potential Events - Currently being investigated in accordance with section 6(2) of the Exemption Order to determine whether any of the events were mining related.

Section 2 – Clause 10 2(c) (i) Production and Exploration Summary						
Production (HUN and WDL)	Month (Nov-24)	YTD (CY)	Limit	Status		
Production Tonnes Huntly	1.6	18.5				
Production Tonnes Willowdale	8.0	9.5				
Total Bauxite Production Tonnes	2.4	27.9	38 MT			
Exploration	Month (Nov-24)	YTD (CY)	Limit	Status		
Total Exploration Holes	1,875	57,361	105,000			

1	
	Legend
	Within Limit
	Approaching Limit
	Above Limit

Section 3 Clause 10 2(c) (i) and Clause 10 2(c) (iii) **Activities Summary and Forecast**

Area	November 2024		December 2024		January 2025		5		
	*Cleared	Stabilised	Seeded	*Clearing	Stabilised	Seeded	*Clearing	Stabilised	Seeded
Huntly									
Total HUN Mine Disturbance Footprint (ha)	19.26	11.27	0	20	60	67	17	61	91
Total WDL mine disturbance footprint (ha)	0	2.72	0	0	0	0	0	0	43.8

Definitions

- · Cleared disturbance to native vegetation and other flora
- · Stabilised- in relation to an area that has been disturbed, means carry out landscaping, ripping and other appropriate operations to prevent erosion of sediment, promote infiltration and manage surface water runoff
- Seeded landform established and seeding complete

¹ Refers only to monitors located areas covered by the Exemption Order.

^{*} Clearing only considers completed hectares



Monthly Reporting Dashboard – Page 2

Section 4 – Clause 2(c) (ii)
Activities Ceased during the Period for Huntly

Maps for Huntly

Aron	November 2024					
Area	Haul Roads ^(a)	Infrastructure ^(b)	Mining			
Within 1km Reservoir (ha)	0	0	0			
Serpentine Pipehead Dam Catchment (ha)	0	0	0			
Within RPZ and >16% average slope (ha)	0	0	0			
Within 10m of BC nesting/significant trees (ha)	0	0	0			

Definitions

- (a) Haul roads includes road infrastructure
- **(b)** Infrastructure Includes drainage control, mining and monitoring infrastructure

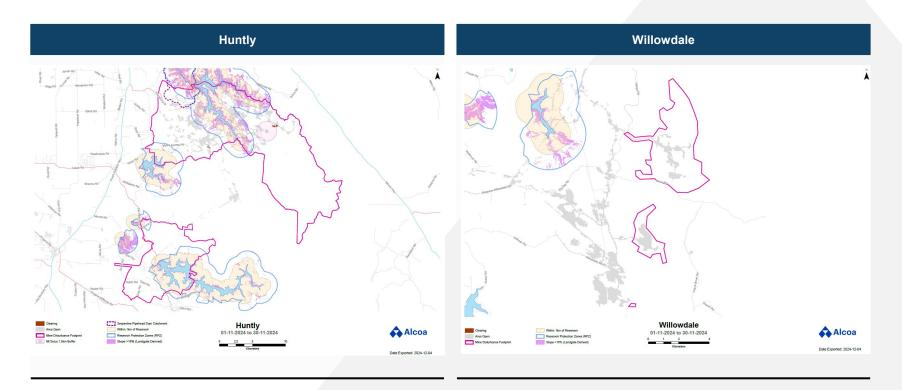
No cessation activities to report this month

Maps for Willowdale

Cessation of mining activities in the above-mentioned areas is not applicable to the Willowdale mine

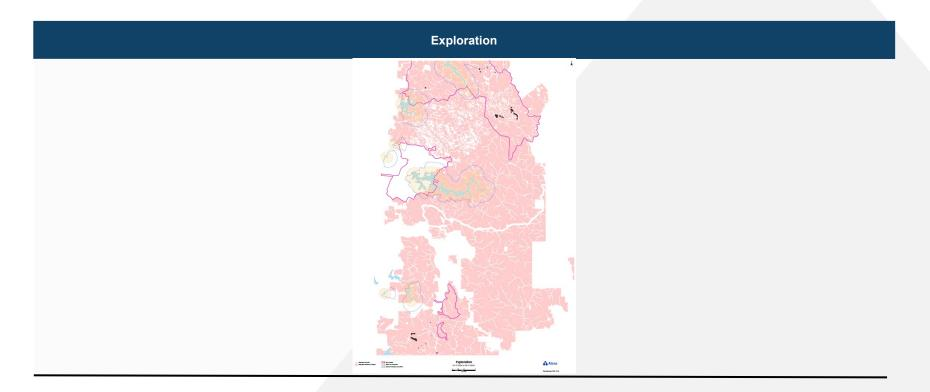


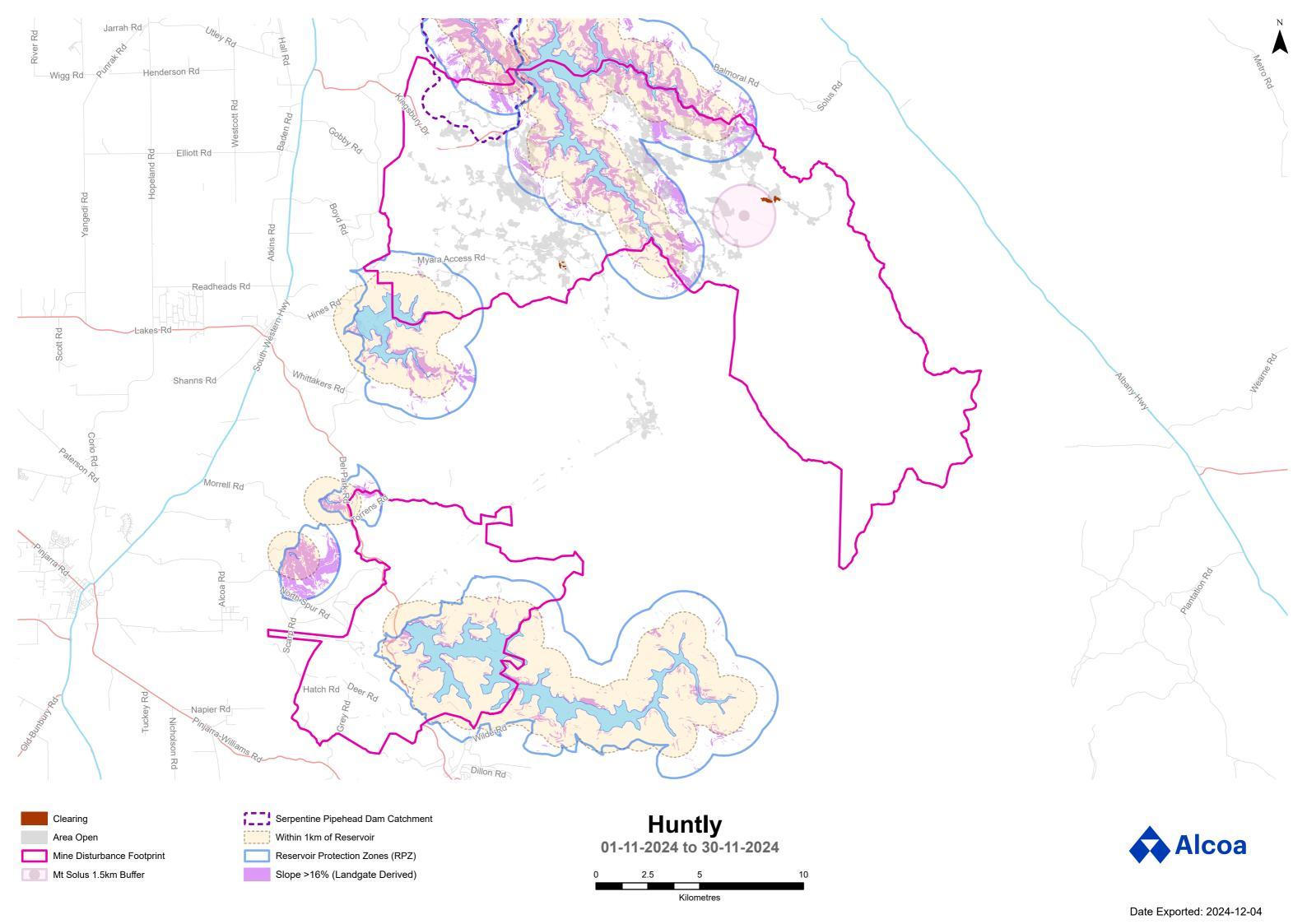
Appendix A – Monitoring Results

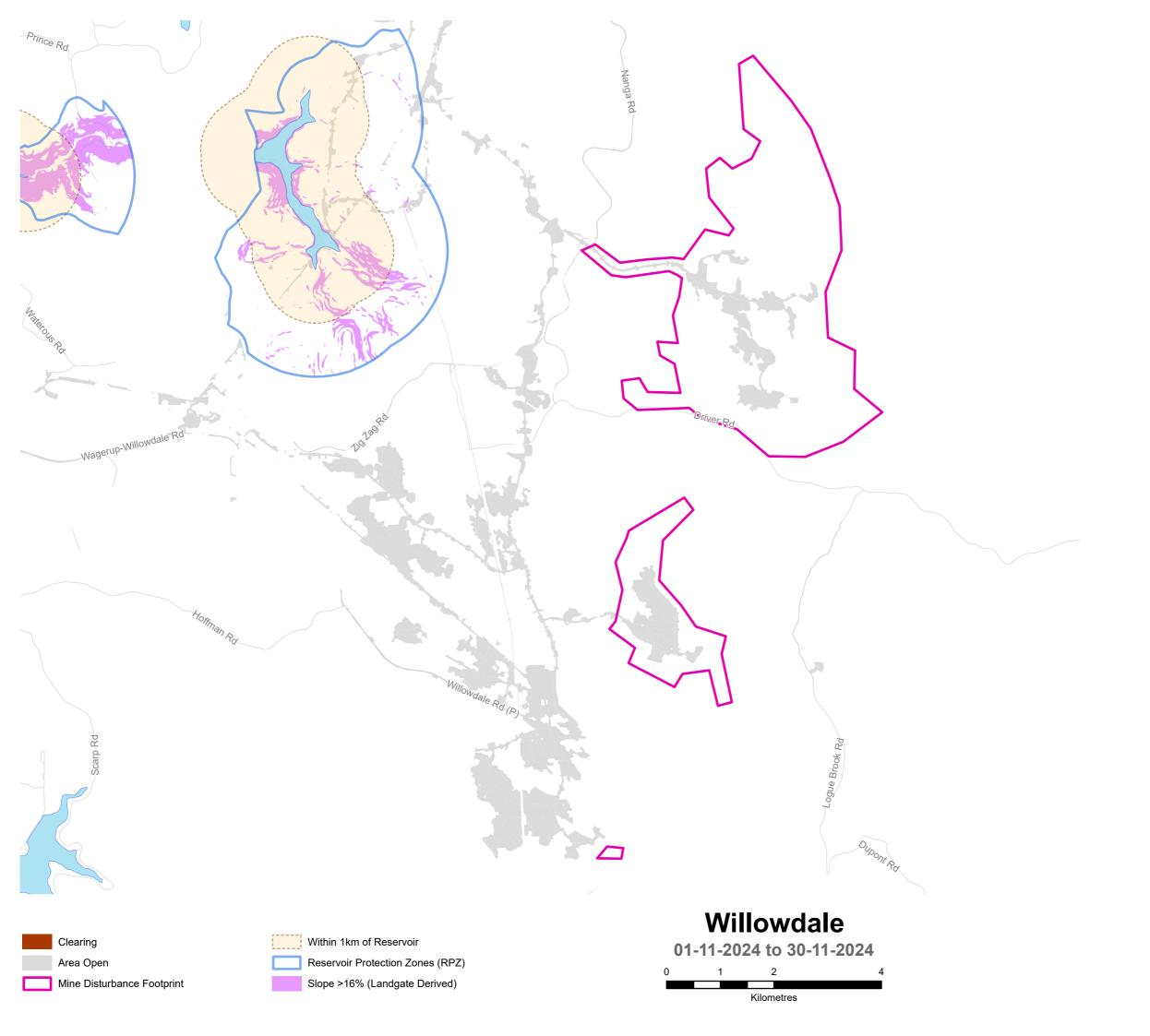




Appendix A – Monitoring Results









Date Exported: 2024-12-04

